

#### Wildfire Potential Today

**Elevated wildfire potential Friday** 

#### **Key Messages**

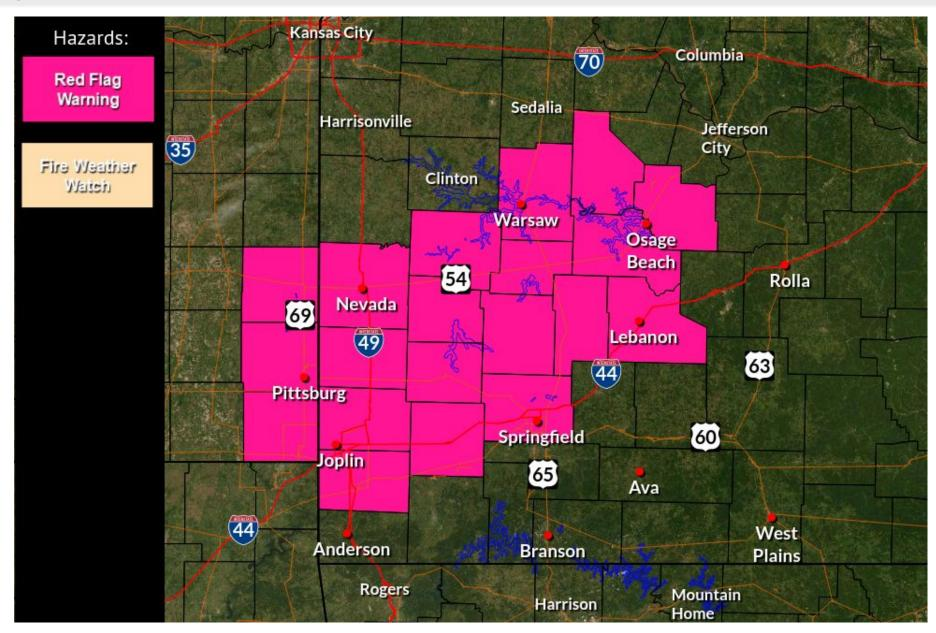
- → SW winds gusting 35-45 mph
- → Humidity values dropping to 20-30%
- → Grassland Fire Danger Index is very high to extreme

### **NEW Important Updates**

→ Initial issuance

#### **Next Scheduled Briefing**

→ Thursday afternoon



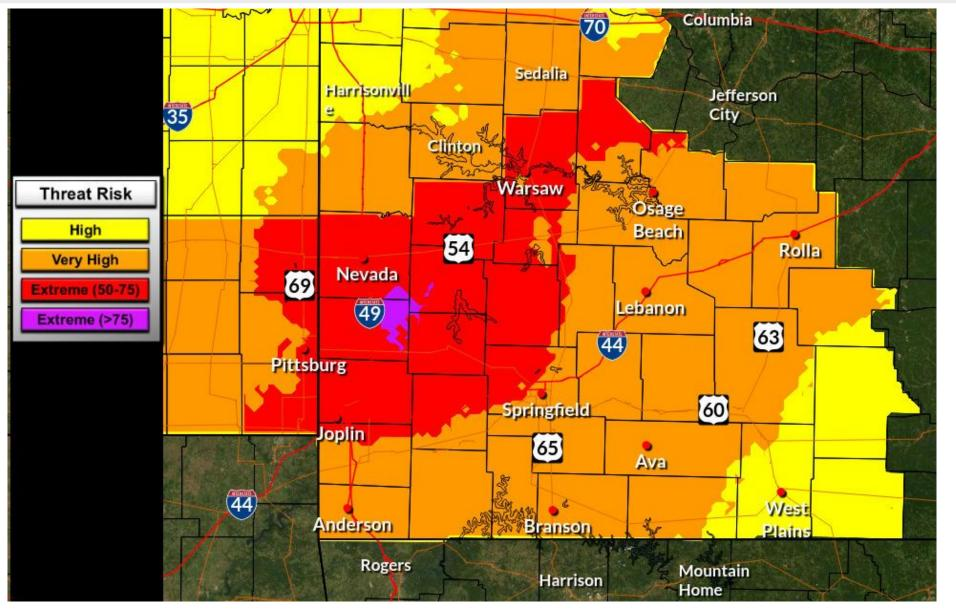
**Red Flag Warning Noon to 9pm Today** 





## Grassland Fire Danger Index Today

Very high to extreme grassland fire weather potential



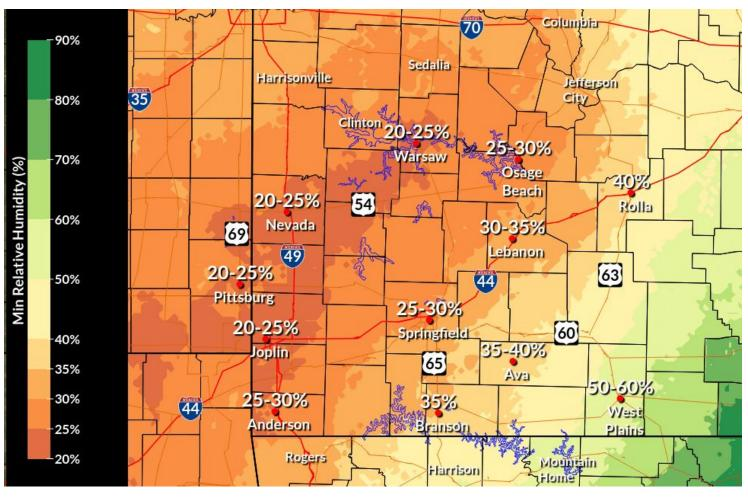
**Grassland Fire Danger Index Today** 





## **Humidity and Wind Today**

Very high to extreme grassland fire weather potential



Sedalia Harrisonville legierson Wind Gust (mile\_per\_hour) 32-310 Beach 54 40,45 Rolla Nevada 35-40 69 Lebanon 49 63 40-45 Pittsburg 35-10 -30 60 Springfield 65 30-35 -25 West Anderson Plains

**Minimum Humidity** 

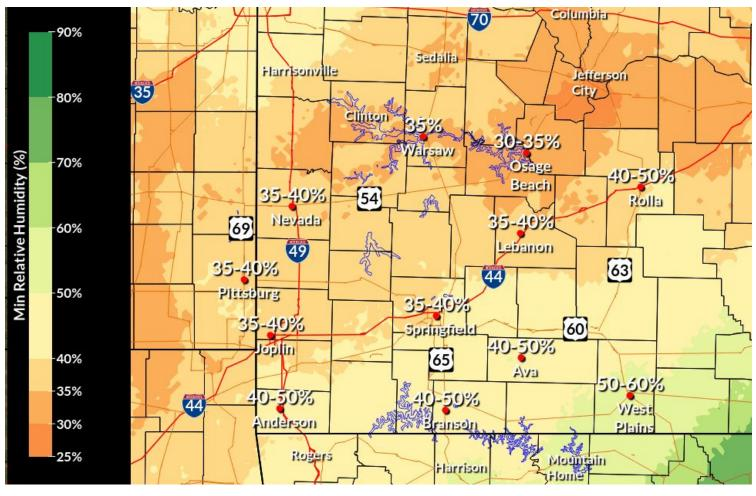
**Maximum Wind Gusts** 

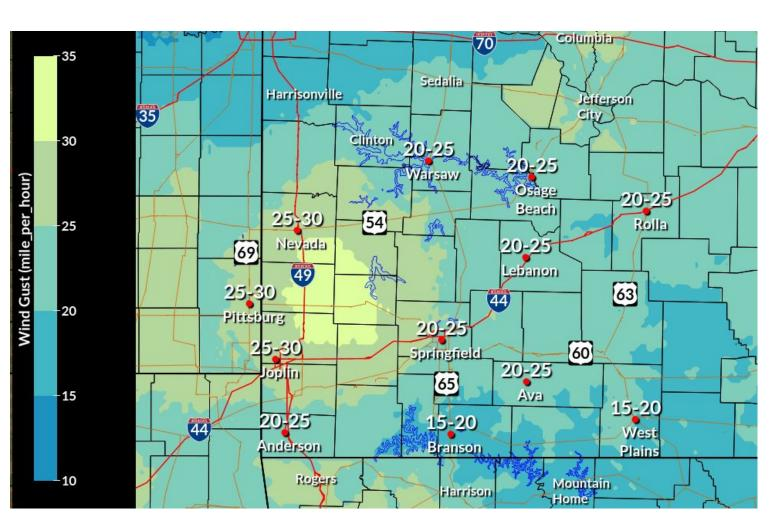




# **Humidity and Wind Friday**

**Elevated fire weather potential** 





**Minimum Humidity** 

**Maximum Wind Gusts** 





#### **Additional Resources**

#### **For Additional Information**

- **NWS Springfield Webpage**
- **IDSS Point Forecasts**
- **Graphical Hazardous Weather Outlook**  $\rightarrow$
- Fire Weather Dashboard
- **NWS Springfield Fire Page**
- NWS Spot Forecast Page



Follow @NWSSpringfield







